# The Canadian Field-Naturalist

# First records of two freshwater mussel Species at Risk, Mapleleaf (*Quadrula quadrula*) and Lilliput (*Toxolasma parvum*), in the Canard River, Ontario, with implications for freshwater mussel recovery in the Detroit River

TODD J. MORRIS<sup>1,\*</sup>, MARGARET N. SHELDON<sup>1</sup>, and KELLY A. MCNICHOLS-O'ROURKE<sup>1</sup>

<sup>1</sup>Great Lakes Laboratory for Fisheries and Aquatic Sciences, Fisheries and Oceans Canada, 867 Lakeshore Road, Burlington, Ontario L7S 1A1 Canada

\*Corresponding author: todd.morris@dfo-mpo.gc.ca

Morris, T.J., M.N. Sheldon, and K.A. McNichols-O'Rourke. 2020. First records of two freshwater mussel Species at Risk, Mapleleaf (*Quadrula quadrula*) and Lilliput (*Toxolasma parvum*), in the Canard River, Ontario, with implications for freshwater mussel recovery in the Detroit River. Canadian Field-Naturalist 134(2): 179–188. https://doi.org/10. 22621/v134i2.2549

# Abstract

Freshwater mussels of the family Unionidae are among the world's most imperilled animals. A third of Canadian species have been assessed by the Committee on the Status of Endangered Wildlife in Canada as Extirpated, Endangered, Threatened, or Special Concern, with losses attributed to natural system modifications such as damming, pollution, exploitation for buttons and pearls, urbanization, and the introduction and subsequent effects of aquatic invasive species. In the Great Lakes basin, the introduction of dreissenid mussels in the 1980s caused catastrophic declines, with remnant populations restricted to lotic riverine habitats. In southwestern Ontario, the Canard River is the largest remaining direct tributary of the Detroit River that could provide a source of mussels to aid natural recovery. In 2019, nine sites in the Canard River were sampled using a timed-search approach (4.5 person-hours/site) with a combination of tactile searching by hand and mussel scoops (7-mm mesh) or underwater viewers. The search yielded 362 individuals of eight species, including two Species at Risk, Mapleleaf (*Quadrula quadrula*) and Lilliput (*Toxolasma parvum*), which had never been previously recorded in the Canard River.

Key words: Bivalve; Unionidae; Great Lakes; Zebra Mussel; Dreissena polymorpha; Quagga Mussel; Dreissena rostriformis bugensis; Asian Clam; Corbicula fluminea

# Introduction

Freshwater bivalves have undergone large-scale global declines and are now among the most imperilled taxa in the world with ~40% of species considered at risk (Lopes-Lima et al. 2018). Within this group, the freshwater mussels of the order Unionida and family Unionidae are the most at risk. Lopes-Lima et al. (2018) report that 45% of the more than 800 species of Unionida have undergone assessment by the International Union for Conservation of Nature and are considered Near-Threatened. Threatened, or Extinct while at least two-thirds of the ~300 North American members of the family Unionidae are considered at risk (Williams et al. 1993; Lopes-Lima et al. 2018). In Canada, 46% of Unionida are considered vulnerable to extirpated (CESCC 2016) and 19 species (35%) of Unionidae have already been assessed as Extirpated, Endangered, Threatened, or Special Concern by the Committee on the Status of

### Endangered Wildlife in Canada (COSEWIC).

Global declines have been attributed to a variety of causes including natural system modifications, such as damming, pollution, exploitation for buttons and pearls, urbanization, and the introduction and subsequent effects of aquatic invasive species (COSEWIC 2016; Lopes-Lima et al. 2018). Although all of these have contributed to the decline of Canadian freshwater mussels, the arrival and establishment of dreissenid mussels (Zebra Mussel [Dreissena polymorpha] and Quagga Mussel [Dreissena rostriformis bugensis]) in the Great Lakes basin in the mid-1980s proved particularly catastrophic (Mackie 1991; Ricciardi et al. 1998). In little more than a decade after their arrival, dreissenids had contributed to the near total extirpation of freshwater unionid mussels from Lake St. Clair (Nalepa et al. 1996), the Detroit River (Schloesser et al. 1998, 2006), and the western basin of Lake Erie (Schloesser and Nalepa 1994).

As the planktonic veliger larvae of dreissenid mussels are not well adapted to establishment in lotic systems, it was recognized early that upstream riverine habitats would represent important refuges for Ontario mussels (Clarke 1992). Two major river systems (Sydenham and Thames Rivers) and several smaller ones (Belle, Puce, and Ruscom Rivers for Lake St. Clair; Canard River for the Detroit River; Big Creek and Clear Creek in the western basin of Lake Erie) provide Canadian refuges for freshwater mussels of Lake St. Clair, the Detroit River, and the western basin of Lake Erie. The Sydenham and Thames Rivers represent Canada's most speciose rivers, with historical complements of 35 species in each system and relatively intact assemblages of 34 and 32 species remaining in each system, respectively (McNichols-O'Rourke et al. 2012). The smaller tributaries of the southern shore (Belle, Puce, and Ruscom Rivers) have comparably smaller and less speciose assemblages (4-8 species; McNichols-O'Rourke et al. 2012; Fisheries and Oceans Canada unpubl. data); however, these five systems all represent potential sources of recolonizers for the Lake St. Clair system.

In contrast to the multiple rivers of the Lake St. Clair drainage, the Canard River represents the one river system in Canada that drains directly into the Detroit River. Morris and Di Maio (1998-1999) provided the only available information on the Canard River mollusc fauna when they surveyed three sites on the river in 1993, collecting only 15 individuals of five species. Despite the low species richness and abundance, the direct outflow of the Canard River into the Detroit River makes it a potentially important source of natural recolonizers of the Detroit River if recovery is likely to occur. The study described here was designed to assess the current status and distribution of the freshwater mussel assemblage of the Canard River with the goal of understanding the potential for this assemblage to contribute to future natural recolonization of the Detroit River.

# Methods

The Canard River, located in southwestern Ontario on the Essex Clay Plain, is a small low-gradient river draining an area of 347 km<sup>2</sup>. Land use in Essex County, including the Canard River watershed, is primarily agricultural (80–85%); only 4.5% of the watershed is forested and <1% is considered wetland (Essex Region Conservation Authority 2015). Riparian forest is sparse in the Canard River watershed with only 7.9% of riverbanks forested. Natural flow patterns in the system have been heavily altered in some areas through realignment by artificial means to support agriculture, and provincial guidelines for nitrates, nitrites, ammonia, total phosphorus, and suspended solids are regularly exceeded (Essex Region Conservation Authority 2015).

On 15 July 2019, visual reconnaissance of the watershed was conducted to determine which sites would be sampled between 16 and 18 July 2019. Sites were evaluated based on location in the watershed (coverage and proximity to other sites), access, water depth, turbidity, substrate type, and any evidence of the presence of mussels (e.g., shells or middens). The three sites surveyed by Morris and Di Maio (1998-1999) in 1993 were revisited during this reconnaissance trip. In total, nine sites were selected for a full survey based on the parameters outlined above: two represented the historical sites of Morris and Di Maio (1998-1999) and seven were new. These sites were arranged such that seven, including both historical sites, were located in the main branch of the Canard River and two were located in the south branch (Table 1; Figure 1).

Physical data were collected at each site using a range of equipment. Air temperature (Hanna HI98311 DiST 5 EC/TDS/Temperature Tester; ITM Instruments Inc., Newmarket, Ontario, Canada), wind speed (Kestrel 2000 Pocket Wind Meter; ITM Instruments Inc., Newmarket, Ontario, Canada), and weather by visual observation were recorded from the side of the river before the survey began. Additional

Site code	Drainage	Water body	Latitude, °N	Longitude, °W	Survey date
CRD-CRD-01	Lake Erie	Canard River (main branch)	42.12329	82.84820	18 July
CRD-CRD-09	Lake Erie	Canard River (main branch)	42.13216	82.87779	17 July
CRD-CRD-08	Lake Erie	Canard River (main branch)	42.14094	83.00359	17 July
CRD-CRD-02	Lake Erie	Canard River (main branch)	42.15915	83.01888	18 July
CRD-CRD-06	Lake Erie	Canard River (main branch)	42.17483	83.03442	16 July
CRD-CRD-05	Lake Erie	Canard River (main branch)	42.18673	83.07065	16 July
CRD-CRD-10	Lake Erie	Canard River (south branch)	42.14268	83.06861	18 July
CRD-CRD-07	Lake Erie	Canard River (south branch)	42.16492	83.07537	17 July
CRD-CRD-04	Lake Erie	Canard River (main branch)	42.16947	83.09765	16 July

TABLE 1. Sites, in upstream to downstream order, and dates of surveys by Fisheries and Oceans Canada in 2019.

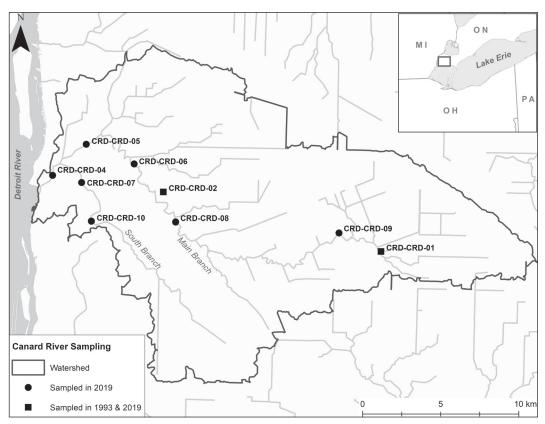


FIGURE 1. Location of nine sites surveyed in the Canard River by Fisheries and Oceans Canada in 2019.

parameters were collected from the river: water clarity (60-cm turbidity tube; Hoskin Scientific Ltd., Oakville, Ontario, Canada), water velocity (OTT MF Pro Flow Meter; OTT HydroMet, Loveland, Colorado, USA), and water chemistry, including water temperature, conductivity, total dissolved solids, optical dissolved oxygen, pH, and turbidity (EXO handheld display and EXO2 Multiparameter Sonde; YSI Inc., Yellow Springs, Ohio, USA). These measurements were made at a single point in the search area before the survey began. Once the survey was complete, the length of reach searched was measured using a laser 1200s range finder 7 × 25 (Nikon Corporation, Melville, New York, USA). The average depth throughout the search area was measured using a metre stick. Degree of siltation, stream habitat type as per the Ontario Stream Assessment Protocol (Stanfield 2010), and substrate composition were estimated visually and averaged across the search area. Definitions of substrate sizes were taken from Stanfield (2010): boulder (>250 mm in diameter), rubble (65-250 mm), gravel (2-65 mm), sand (<2 mm), and "other" material (mud, muck, silt, and detritus).

Surveys were conducted in wadable habitats (maximum depth searched = 1.56 m) following the timedsearch methods of Metcalfe-Smith et al. (2000), whereby each site was surveyed for 4.5 person-hours (p-h) by a four- or five-person crew using a combination of mussel viewers, mussel scoops (7-mm mesh; Wright et al. 2017), and tactile searching. Each animal found alive was identified (Clam Counter, version 1.3.4, Toronto Zoo, Toronto, and Fisheries and Oceans Canada, Ottawa, Ontario, Canada; https://play. google.com/store/apps/details?id=com.torontozoo. clamcounter&hl=en), counted, measured using calipers (maximum length), and visually sexed (if sexually dimorphic) before being returned to the river. Shells of species not observed alive at the site were also counted and recorded. Evidence of dreissenid mussel infestation (presence of live animals or remnant byssal threads attached to individual mussels) was recorded for each site.

When at least 100 individuals of a species were collected, length-frequency distributions were examined using a Shapiro-Wilk test for normality in RStudio version 1.1.383 (RStudio Team 2016).

Normality tests were used to assist with interpreting the length–frequency distributions. Recent recruitment was assessed by determining the proportion of individuals of each species considered to be juveniles, based on shell length less than an established cut-off value. For Mapleleaf (*Quadrula quadrula*), the cut-off value was 50 mm as stated in COSEWIC (2016). For Giant Floater (*Pyganodon grandis*), the general cutoff of 25 mm as outlined in Haag and Warren (2007) was used as no species-specific data were available.

# Results

The Canard River sites can be characterized as having little flow (<0.07 m/s), poor visibility, moderate to high turbidity, soft substrates, and a moderate to high degree of siltation (Table 2). In all, 362 live individuals representing eight species were observed across the nine sites (Table 3, Figures S1-S8). Site abundance and species richness were greatest at sites in the middle portion of the main branch (sites CRD-CRD-02, 08, and 09; sites 02 and 08 are rather unremarkable with regard to the physical data shown in Table 2). Of these 362 individuals, 119 (33%) were Species at Risk (SAR) representing two species: Mapleleaf (federally Special Concern, SARA Registry 2019a) and Lilliput (Toxolasma parvum; federally Endangered, SARA Registry 2019b; Figure 2). Giant Floater was the most abundant species (140 individuals) representing 39% of all unionids detected. Mapleleaf was the most abundant SAR (105 individuals) and the second-most abundant species overall representing 29% of unionids found. Paper Pondshell (Utterbackia imbecillis), although low in abundance (<4% of all individuals), was the most widespread species, as it was found at five of the nine sites (55%). Total unionid species richness ranged from zero at CRD-CRD-01 to eight species at CRD-CRD-02 and CRD-CRD-08. Live SAR richness at a site ranged from zero (four sites) to two species at CRD-CRD-02 and CRD-CRD-08. No additional species were detected as only shells/valves. Four of the species found, including both SAR, had not been detected in the Canard River previously (Q. quadrula, T. parvum, T. truncata, and U. imbecillis). One live Fatmucket (Lampsilis siliquoidea) was found during the 1993 surveys but no evidence of this species was detected in 2019. Evidence of dreissenid infestation (live animals or byssal threads attached to individual mussels; proportion of animals infested not recorded) was found at the two most downstream sites on the main branch (CRD-CRD-04 and CRD-CRD-05) as well as the most upstream site in the south branch (CRD-CRD-10). Although no evidence of dreissenids was found at the downstream site on the south branch

2019. .Ħ and Oceans Canada Fisheries ĥ River 1 Canard surveyed in the site each at collected Physical data TABLE 2.

				Sites, in ups	Sites, in upstream to downstream order	tream order			
rarameter	CRD-CRD-01	CRD-CRD-01 CRD-CRD-09 CRD-CRD-08 CRD-CRD-02 CRD-CRD-06 CRD-CRD-05 CRD-CRD-10 CRD-CRD-07 CRD-CRD-04	CRD-CRD-08	CRD-CRD-02	CRD-CRD-06	CRD-CRD-05	CRD-CRD-10	CRD-CRD-07	CRD-CRD-04
Weather	Clear/ sunny	Sunny, hot, humid	Overcast, some sun	Clear/sunny	Overcast, humid	Overcast, slight rain	Clear, sunny	Overcast, rain	Cloud, overcast
Air temperature, °C	28.6	35.8	25.7	23.4	27.7	26.7	24.3	24.5	26.1
Wind speed, km/h	2.5	1.5	0.0	2.0	2.4	5.7	0.0	0.0	1.9
Length of reach searched, m	120	288	140	186	73.5	78	74	57	42
Average depth searched, m	0.48	0.66	0.10	0.55	1.25	1.35	0.75	1.44	1.45
Water clarity, m	0.060	0.100	0.090	0.020	0.268	0.171	0.051	0.297	0.342
Water velocity, m/s	0.061	0.010	0.005	0.031	0.008	0.007	0.069	0.007	0.007
Water temperature, °C	24.10	27.90	25.60	25.40	26.60	27.20	22.80	24.64	26.20
Conductivity, μS/cm	952.0	1014.0	841.0	2488.0	1215.0	623.0	579.0	620.0	350.1

Continued.	
TABLE 2.	

				Sites, in ul	Sites, in upstream to downstream order	tream order			
Parameter	CRD-CRD-01	CRD-CRD-01 CRD-CRD-09	9 CRD-CRD-08	3 CRD-CRD-02		CRD-CRD-06 CRD-CRD-05	CRD-CRD-10		CRD-CRD-07 CRD-CRD-04
Total dissolved solids, mg/L	610.160	643.146	542.266	1629.274	790.125	387.150	396.346	405.456	222.393
Optical dissolved oxygen, %	80.6	43.2	53.0	66.7	53.2	54.1	73.9	61.8	47.6
Optical dissolved oxygen, mg/L	6.65	3.47	4.16	5.40	4.30	4.28	6.40	5.11	3.78
pH	7.94	7.67	7.85	7.87	7.68	7.95	8.00	7.99	7.73
Turbidity, FNU	59.40	60.42	120.67	54.5	26.68	33.55	79.52	13.72	11.77
Degree of siltation	Slight	Slight	Heavy	Heavy	Medium	Medium	Medium	Heavy	Heavy
Riffle, %	0	0	0	0	0	0	0	0	0
Pool, %	0	10	0	0	0	0	0	0	0
Run, %	0	0	0	0	0	100	0	0	100
Flat, %	100	06	100	100	100	0	100	100	0
Bedrock, %	0	0	0	0	0	0	0	0	0
Boulder, %	0	5	0	0	0	0	0	5	0
Rubble, %	5	5	0	0	0	0	0	0	0
Gravel, %	10	15	5	0	0	0	1	10	0
Sand, %	0	10	10	5	0	0	1	0	0
Silt,%	0	0	0	0	0	0	0	35	0
Clay, %	50	50	30	40	0	0	35	5	0
Muck, %	35	15	35	50	80	60	40	30	80
Detritus, %	0	0	20	5	20	40	23	15	20

under nameCommon CRD-CRD- CRD-CRD- CRD-05CRD- CRD-06White Heelsplitter $-$ 38135 $-$ White Heelsplitter $-$ 38135 $-$ Fragile Papershell $ 3$ $7$ $12$ $-$ Pink Paper Poudshell $   1$ $1$ $-$ Deertoe $    1$ $ -$ Deertoe $      -$ Paper Poudshell $      -$ Deertoe $       -$ Deertoe $       -$ Deertoe $      -$ Deertoe $      -$ Deertoe $      -$ Deertoe $      -$ Deertoe $      -$ Deertoe $   -$ <td< th=""><th></th><th>nstream to down:</th><th>stream order</th><th></th><th></th><th></th><th></th><th>'e</th><th>'ə 57</th></td<>		nstream to down:	stream order					'e	'ə 57
$\begin{array}{c c c c c c c c c c c c c c c c c c c $	111 (27112	Then or Timoned						ooue oo	ouə Aoua
u       White $ 38$ $13$ $5$ $ragile        3 7 12 ragile        3 7 12 ragile        3 7 12 ragile         3 7 12 ragile           1 1 n Giant       S(3), V(4) 9 61 64 n Giant       S(3), V(4) 9 65 34 n Lilliput V(1)  8 5 n Paper       Da     $	CRD- CRD-08		CRD- CRD-05	CRD- CRD-10	CRD- CRD-07	CRD- CRD-04	Total	Relativ abunda %	% cccntr Freque
$ \begin{array}{cccccccccccccccccccccccccccccccccccc$	13		-				57	15.75	44.44
$ \begin{array}{c ccccccccccccccccccccccccccccccccccc$	7 1						22	6.08	33.33
nGiant FloaterS(3), V(4)96164Mapleteaf6534 $n$ LilliputV(1)85 $n$ LilliputV(1)85 $n$ Deertoe17 $a$ Paper44 $a$ Pondshell4 $a$ Pondshell4 $a$ $0$ 50160132 $a$ $0$ 388	- 1 1				S(1)		7	0.55	22.22
Mapleleaf         -         -         65           Itlliput         V(1)         -         65           Deertoe         -         -         65           a         Lilliput         V(1)         -         8           a         Deertoe         -         -         1           a         Paper         -         -         4           dance         0         50         160         1	61	S(1)		7	4		140	38.67	55.56
$max$ LilliputV(1)8 $n^2$ Deertoe1 $kia$ Paper4 $kia$ Paper4 $kia$ Pondshell4 $kia$ Pondshell $kia$ Pondshell $kia$ Pondshell $kia$ Pondshell $kia$ $kia$ $kia$ $kia$ $kia$ $kia$ $kia$ $kia$ <		2	Ι	Ι	Ι	4	105	29.01	44.44
<sup>7</sup> Deertoe — 1 1 <i>kia</i> Paper – 4 <i>s</i> Pondshell — 4 Indance 0 50 160 cies 0 3 8		I	1	I	V(2)	Ι	14	3.87	33.33
<i>kia</i> Paper s Pondshell — — 4 Indance 0 50 160 cies 0 3 8	- 1 7						~	2.21	22.22
Indance 0 50 160 cies 0 3 8	4 4	7	7			7	14	3.87	55.56
cies 0 3 8	160	4	4	2	4	9	362		
	8	2	3	1	1	7	~		
total species 2 3 8 8 3 3 richness	∞	3	3	1	3	2	8		
Effort, person-h 4.5 4.5 4.5 4.5 4.5 4.5	4.5	4.5	4.5	4.5	4.5	4.5	40.5		

TABLE 3. Results of timed-search surveys at nine sites in the Canard River by Fisheries and Oceans Canada in 2019.

# THE CANADIAN FIELD-NATURALIST




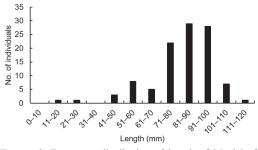
FIGURE 2. Two federally listed mussel Species at Risk were found in the Canard River: a. Mapleleaf (*Quadrula quadrula*) and b. Lilliput (*Toxolasma parvum*). Photos: Fisheries and Oceans Canada.

(CRD-CRD-07), shells of the invasive Asian Clam (*Corbicula fluminea*) were found there.

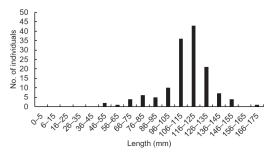
Mapleleaf were 23.3–114.4 mm (mean 82 mm) in length and represented a non-normal, left-skewed distribution (W = 0.76, P = 0.003; Figure 3). Juveniles recently recruited into the population represented 4.7% (five individuals) of the observed Mapleleaf. Giant Floater lengths were 52.2–170.0 mm (mean 114.9 mm) and represented a non-normal, left-skewed distribution (W = 0.657, P < 0.001; Figure 4). No individuals below the 25 mm length threshold representing juveniles were detected, although Giant Floater is a very fast-growing species and perhaps not well represented by that generalized cut-off threshold length.

# Discussion

In contrast with the severe impacts of the dreissenid invasion observed in the nearby Detroit River (Schloesser *et al.* 2006), it is clear that the Canard River still maintains a relatively intact mussel assemblage. Morris and DiMaio (1998–1999) collected only 15 specimens of five species from three sites in 1993, whereas our study collected over 20 times the number of individuals (362) and four additional spe-



**FIGURE 3.** Frequency distribution of length of Mapleleaf (*Quadrula quadrula*) observed in the Canard River (n = 105) by Fisheries and Oceans Canada in 2019.



**FIGURE 4.** Frequency distribution of length of Giant Floater (*Pyganodon grandis*) observed in the Canard River (n = 140) by Fisheries and Oceans Canada in 2019.

cies. However, we are cautious in interpreting this as a meaningful change because of the difference in effort between this study and that of Morris and DiMaio (1998–1999). Our study employed the 4.5 p-h effort recommended by Metcalfe-Smith *et al.* (2000) for sampling freshwater mussel communities in southern Ontario, whereas the earlier study used only a 1 p-h effort, and we surveyed three times as many sites. In terms of catch-per-unit-effort (CPUE), that of the historical study was 5 individuals/h, while that of the current study was 8.9 individuals/h. By comparison, the similarly sized Ruscom and Belle rivers on the nearby south shore of Lake St Clair support eight and four species respectively, with CPUE of 15 and 1.6 animals/h (McNichols-O'Rourke *et al.* 2012).

The discovery of new occurrences for two SAR in the Canard River is important as neither Mapleleaf nor Lilliput was detected during the 1993 sampling of Morris and DiMaio (1998–1999). Metcalfe-Smith *et al.* (2000) indicated that increasing the search effort from 1.5 p-h (slightly more than used in the historical survey) to the 4.5 p-h used here can result in a doubling of the detection of rare species and an over-

Vol. 134

all species detection increase of 37%. It is possible that the detection of these two SAR may simply be the result of increased effort as predicted by Metcalfe-Smith *et al.* (2000). Lilliput fits the Metcalfe-Smith *et al.* (2000) definition of a rare species and only represented <4% of mussels at any site. However, given that Mapleleaf was the second-most abundant species found during this study, it does not meet the definition of a rare species; it was found to occur at a rate of 7.5 individuals/h at a site that was sampled in 1993 without detection. Thus, it seems likely that there has been a change in its distribution and/or abundance over the last 16 years.

In a large study looking at the distribution of mussels on the United States side of the Lake St. Clair/ Detroit River/western Lake Erie corridor, Zanatta et al. (2015) surveyed 141 sites at 48 separate locations and found that Mapleleaf was the most abundant species, particularly in the western basin of Lake Erie. After looking at the historical work of Nalepa and Gauvin (1988) and Clark (1944), Zanatta et al. (2015) suggested that this dominance by Mapleleaf represented a real change from historical conditions, facilitated by the ability of the species to shed attached dreissenid mussels and its short brooding time (e.g., equilibrium life history strategy of Haag 2012). New locations for Mapleleaf have recently been found in other Canadian waters, including several coastal wetlands of Lake Ontario (Wright et al. 2020), and Hoffman et al. (2018) have shown that Mapleleaf likely moved into Lake Ontario after the opening of the Welland Canal by way of its highly vagile host Channel Catfish (Ictalurus punctatus). COSEWIC recently reassessed the status of the Great Lakes-Upper St. Lawrence designatable unit of Mapleleaf in Canada and recommended a change in status from Threatened to Special Concern in part because of the discovery of new locations for the species (COSEWIC 2016). All of these lines of evidence support the conclusion that Mapleleaf is expanding its range in southern Ontario and the discovery in the Canard River likely represents a new occurrence.

The significance of refuge sites for the preservation and eventual recovery of unionid mussels in the Great Lakes basin has been known for some time. Early in the dreissenid invasion process, Clarke (1992) recognized that Ontario's Sydenham River and its rich mussel fauna would likely act as an important repository for mussel diversity as dreissenids spread throughout the Great Lakes basin. Coastal wetland habitats in Lake St. Clair and Lake Erie were identified early as important habitats because of a combination of flow patterns and physical habitat properties that combine to keep dreissenid settlement rates low (Nichols and Amberg 1999; Zanatta *et al.* 2002;

Bowers and Szalay 2004). Early in the response to the dreissenid invasion, the National Native Mussel Conservation Committee (1998) in the United States developed a national strategy that included recognition of the importance of riverine refuges. Cope *et al.* (2003) assessed whether *in situ* refuges were an effective means to protect threatened mussel populations, and recent efforts have been made to predict where these refuges may occur in the lower Great Lakes (Bossenbroek *et al.* 2018).

Schloesser et al. (2006) concluded that there were no natural refuges for native mussels along the main channel of the Detroit River and that native mussels were extirpated from the system. However, in the face of declines in dreissenid mussels in Lake St. Clair (the main source population) during the 1990s and projected continued declines, they believed that recovery might be possible if a refuge could be found. The discovery of a refuge population in the Canard River in 2019, so closely associated with the Detroit River, represents a significant source of potential recolonizers of the Detroit River. Eight years earlier, Zanatta et al. (2015) found no sign of live mussels at three of four locations in the Detroit River drainage on the United States side. Only the furthest downstream location, at the mouth of the Huron River near the outflow of the Detroit River, yielded live unionids. However, its extreme downstream location and the low abundance of mussels (nine) bring into question the importance of this location to recovery of the Detroit River fauna. Recently, Allred et al. (2020) initiated the first native mussel surveys of the Detroit River itself since Schloesser et al. (2006). Surveying 56 sites, they found live unionids at only five, with two (both immediately downstream of the Canard River outflow) yielding 96% (212/220) of all individuals, further supporting the idea that the Canard River may be an important source of individuals for future recovery in the Detroit River.

The presence of an intact mussel assemblage in the Canard River is an encouraging sign for future recovery of freshwater mussels throughout the Lake St. Clair/Detroit River/western Lake Erie corridor. Additional sampling in the Canard River system and other nearby rivers and wetlands, including those of the southern Lake St. Clair shoreline (e.g., Puce River) and western Lake Erie (e.g., Big Creek complex), will help evaluate the ongoing status of this assemblage and determine whether other Canadian refuges exist. The simultaneous discovery of new populations of two federally listed SAR in the Canard River will support the recovery of these species and indicates that the Canard River will likely play an important role in the restoration and recovery of Canada's freshwater mussel fauna in the future.

Writing – Original Draft: T.J.M. and M.N.S.; Writing – Review & Editing: T.J.M., K.A.M.-O., and M.N.S.; Conceptualization: T.J.M.; Investigation: T.J.M., K.A.M.-O., and M.N.S.; Methodology: T.J.M., K.A.M.-O., and M.N.S.; Formal Analysis: T.J.M. and M.N.S.; Funding Acquisition: T.J.M.

# Acknowledgements

We thank Maria Dolan, Brooklyn Foucault, Samuel Turner, Kali Zammit (Fisheries and Oceans Canada), and Jessica Owen (Ontario Ministry of Natural Resources and Forestry) for their field assistance and data entry support. We also thank Dave Andrews and Elliot Quider, Fisheries and Oceans Canada, for creating the GIS map. Funding for this project was provided by the Fisheries and Oceans Canada Species at Risk Program. Sampling was conducted under Fisheries and Oceans Canada Species at Risk permit 19-PCAA-00026 to T.J.M.

# Literature Cited

- Allred, S.S., D.A. Woolnough, T.J. Morris, and D.T. Zanatta. 2020. Status update for native mussels in the Detroit River. Page 20 in Proceedings of the 2019 Canadian Freshwater Mollusc Research Meeting: December 3–4, 2019, Burlington, Ontario. *Edited by* T.J. Morris, K.A. McNichols-O'Rourke, and S.M. Reid. Technical report 3352. Fisheries and Aquatic Sciences, Fisheries and Oceans Canada, Ottawa, Ontario, Canada. Accessed 27 April 2020. https://waves-vagues.dfo-mpo.gc.ca/Library/ 4084724x.pdf.
- Bossenbroek, J.M., L.E. Burlakova, T.C. Crail, A.Y. Karatayev, R.A. Krebs, and D.T. Zanatta. 2018. Modeling habitat of freshwater mussels (Bivalvia: Unionidae) in the Lower Great Lakes 25 years after the *Dreissena* invasion. Freshwater Science 37: 330–342. https://doi.org/ 10.1086/697738
- Bowers, R., and F. De Szalay. 2004. Effects of hydrology on unionids (Unionidae) and Zebra Mussels (Dreissenidae) in a Lake Erie coastal wetland. American Midland Naturalist 151: 286–300. https://doi.org/10.1674/ 0003-0031(2004)151[0286:eohouu]2.0.co;2
- CESCC (Canadian Endangered Species Conservation Council). 2016. Wild species 2015: the general status of species in Canada. CESCC, Ottawa, Ontario, Canada. Accessed 28 April 2020. https://www.registrelep-sara registry.gc.ca/virtual\_sara/files/reports/Wild%20Species %202015.pdf.
- Clarke, A.H. 1992. Ontario's Sydenham River, an important refugium for native freshwater mussels against competition from the zebra mussel *Dreissena polymorpha*. Malacology Data Net 3: 43–55.
- Clark, C.F. 1944. The fresh-water naiads of Auglaize County, Ohio. Ohio Journal of Science 44: 167–176.
- Cope, W.G., M.C. Hove, D.L. Waller, D.J. Hornbach, M.R. Bartsch, L.A. Cunningham, H.L. Dunn, and A.R. Kapuscinski. 2003. Evaluation of relocation of unionid mussels to *in situ* refugia. Journal of Molluscan Studies

69: 27-34. https://doi.org/10.1093/mollus/69.1.27

- COSEWIC (Committee on the Status of Endangered Wildlife in Canada). 2016. COSEWIC assessment and status report on the Mapleleaf *Quadrula quadrula*, Great Lakes–Upper St. Lawrence population and Saskatchewan–Nelson Rivers population, in Canada. COSEWIC, Ottawa, Ontario, Canada.
- Essex Region Conservation Authority. 2015. Essex Region Source Protection Area: updated assessment report. Essex Region Conservation Authority, Essex, Ontario, Canada. Accessed 10 July 2020. https://essexregionconservation. ca/wp-content/uploads/2018/04/chapter-2-watershedcharacterization.pdf.
- Haag, W.R. 2012. North American Freshwater Mussels: Natural History, Ecology and Conservation. Cambridge University Press, Cambridge, United Kingdom. https:// doi.org/10.1017/CBO9781139048217
- Haag, W.R., and M.L. Warren. 2007. Freshwater mussel assemblage structure in a regulated river in the Lower Mississippi River Alluvial Basin, USA. Aquatic Conservation: Marine and Freshwater Ecosystems 17: 25–36. https://doi.org/10.1002/aqc.773
- Hoffman J.R, T.J. Morris, and D.T. Zanatta. 2018. Genetic evidence for canal-mediated dispersal of Mapleleaf, *Quadrula quadrula* (Bivalvia: Unionidae) on the Niagara Peninsula, Canada. Freshwater Science 37: 82– 95. https://doi.org/10.1086/696127
- Lopes-Lima, M., L.E. Burlakova, A.Y. Karatayev, K. Mehler, M. Seddon, and R. Sousa. 2018. Conservation of freshwater bivalves at the global scale: diversity, threats and research needs. Hydrobiologia 810: 1–14. https://doi. org/10.1007/s10750-017-3486-7
- Mackie, G.L. 1991. Biology of the exotic zebra mussel Dreissena polymorpha in relation to native bivalves and its potential impact in Lake St Clair. Hydrobiologia 219: 251–268. https://doi.org/10.1007/BF00024759
- McNichols-O'Rourke, K.A., A. Robinson, and T.J. Morris. 2012. Summary of freshwater mussel timed search surveys in southwestern Ontario in 2010 and 2011. Manuscript report 3009. Fisheries and Aquatic Sciences, Fisheries and Oceans Canada, Ottawa, Ontario, Canada. Accessed 28 April 2020. https://waves-vagues.dfo-mpo. gc.ca/Library/349416.pdf.
- Metcalfe-Smith, J.L., J. Di Maio, S.K. Staton, and G.L. Mackie. 2000. Effect of sampling effort on the efficiency of the timed search method for sampling freshwater mussel communities. Journal of the North American Benthological Society 19: 725–732. https://doi.org/10. 2307/1468129
- Morris, T.J., and J. Di Maio. 1998–1999. Current distributions of freshwater mussels (Bivalvia: Unionidae) in rivers of southwestern Ontario. Malacological Review 31/32: 9–17.
- Nalepa, T.F., and J.M. Gauvin. 1988. Distribution, abundance, and biomass of freshwater mussels (Bivalvia: Unionidae) in Lake St. Clair. Journal of Great Lakes Research 14: 411–419.
- Nalepa, T.F., D.J. Hartson, G.W. Gostenik, D.L. Fanslow, and G.A. Lang. 1996. Changes in the freshwater mussel community of Lake St. Clair: from Unionidae to Dreissena polymorpha in eight years. Journal of Great

Lakes Research 22: 354–369. https://doi.org/10.1016/S0 380-1330(96)70961-9

- National Native Mussel Conservation Committee. 1998. National strategy for the conservation of native freshwater mussels. Journal of Shellfish Research 17: 1419–1428.
- Nichols, S.J., and J. Amberg. 1999. Co-existence of zebra mussels and freshwater unionids: population dynamics of *Leptodea fragilis* in a coastal wetland infested with zebra mussels. Canadian Journal of Zoology 77: 423– 432. https://doi.org/10.1139/z98-241
- Ricciardi, A., R.J. Neves, and J.B. Rasmussen. 1998. Impending extinctions of North American freshwater mussels (Unionoida) following the zebra mussel (*Dreissena polymorpha*) invasion. Journal of Animal Ecology 67: 613–619. https://doi.org/10.1046/j.1365-2656.1998.00220.x
- RStudio Team. 2016. RStudio: Integrated Development Environment for R. RStudio, Inc. Boston, Massachusetts, USA.
- SARA (Species at Risk Act) Registry. 2019a. Species profile: Mapleleaf (Quadrula quadrula), Great Lakes – Upper St. Lawrence population. Government of Canada. Accessed 9 July 2020. https://species-registry.canada.ca/ index-en.html#/species/933-640.
- SARA (Species at Risk Act) Registry. 2019b. Species profile: Lilliput (Toxolasma parvum). Government of Canada. Accessed 9 July 2020. https://species-registry. canada.ca/index-en.html#/species/1236-901.
- Schloesser, D.W., W.P. Kovalak, G.D. Longton, K.L. Ohnesorg, and R.D. Smithee. 1998. Impact of Zebra and Quagga Mussels (*Dreissena* spp.) on freshwater unionids (Bivalvia: Unionidae) in the Detroit River of the Great Lakes. American Midland Naturalist 140: 299– 313.
- Schloesser, D.W., J.L. Metcalfe-Smith, W.P. Kovalak, G.D. Longton, and R.D. Smithee. 2006. Extirpation of freshwater mussels (Bivalvia: Unionidae) following the invasion of Dreissenid Mussels in an interconnecting river of the Laurentian Great Lakes. American Midland Naturalist 155: 307–320. https://doi.org/10. 1674/0003-0031(2006)155[307:eofmbu]2.0.co;2
- Schloesser, D.W., and T.F. Nalepa. 1994. Dramatic decline of unionid bivalves in offshore waters of western Lake Erie after infestation by the Zebra Mussel, *Dreissena polymorpha*. Canadian Journal of Fisheries and Aquatic Science 51: 2234–2242. https://doi.org/10.1139/f94-226
   Stanfield, L. 2010. Ontario stream assessment proto-

col. Version 8. Fisheries Policy Section. Ontario Ministry of Natural Resources. Peterborough, Ontario, Canada. Accessed 7 May 2020. https://docs.ontario.ca/ documents/2575/226871.pdf.

- Williams, J.D., M.L. Warren, Jr., K.S. Cummings, J.L. Harris, and R.J. Neves. 1993. Conservation status of the freshwater mussels of the United States and Canada. Fisheries 18: 6–22. https://doi.org/10.1577/1548-8446 (1993)018<0006:csofmo>2.0.co;2
- Wright, K.A., K.A. McNichols-O'Rourke, and T.J. Morris. 2020. Timed-search surveys of freshwater mussels in coastal wetland and riverine sites in lakes Ontario, Erie, and St. Clair in 2015. Manuscript report 3192. Fisheries and Aquatic Sciences, Fisheries and Oceans Canada, Ottawa, Ontario, Canada. Accessed 27 April 2020. https:// waves-vagues.dfo-mpo.gc.ca/Library/40862793.pdf.
- Wright, K.A., K.A. McNichols-O'Rourke, M.N. Sheldon, and T.J. Morris. 2017. Freshwater mussel surveys of the Welland River watershed: 2014–16. Manuscript report 3115. Fisheries and Aquatic Sciences, Fisheries and Oceans Canada, Ottawa, Ontario, Canada. Accessed 10 July 2020. https://waves-vagues.dfo-mpo.gc.ca/Library/ 40624857.pdf.
- Zanatta, D.T., J.M. Bossenbroek, L.E. Burlakova, T.D. Crail, F. de Szalay, T.A. Griffith, D. Kapusinski, A.Y. Karateyev, R.A. Krebs, E.S. Meyer, W.L. Paterson, T.J. Prescott, M.T. Rowe, D.W. Schloesser, and M.C. Walsh. 2015. Distribution of native mussel (Unionidae) assemblages in coastal Lake Erie, Lake St. Clair, and connecting channels, twenty-five years after the dreissenid invasion. Northeastern Naturalist 22: 223–235. https://doi.org/10.1656/045.022.0115
- Zanatta, D.T., G.L. Mackie, J.L. Metcalfe-Smith, and D.A. Woolnough. 2002. A refuge for native freshwater mussels (Bivalvia: Unionidae) from the impacts of the exotic Zebra Mussel (*Dreissena polymorpha*) in Lake St. Clair. Journal of Great Lakes Research 28: 479–489. https://doi.org/10.1016/S0380-1330(02)70599-6

Received 12 May 2020 Accepted 29 July 2020 Editor: D.A.W. Lepitzki

# SUPPLEMENTARY MATERIAL:

## **Digital Voucher Specimens.**

FIGURE S1. White Heelsplitter (Lasmigona complanata). Photos: Fisheries and Oceans Canada.

- FIGURE S2. Fragile Papershell (Leptodea fragilis). Photos: Fisheries and Oceans Canada.
- FIGURE S3. Pink Heelsplitter (Potamilus alatus). Photos: Fisheries and Oceans Canada.

FIGURE S4. Giant Floater (Pyganodon grandis). Photos: Fisheries and Oceans Canada.

- FIGURE S5. Mapleleaf (Quadrula quadrula). Photos: Fisheries and Oceans Canada.
- FIGURE S6. Lilliput (Toxolasma parvum). Photos: Fisheries and Oceans Canada.
- FIGURE S7. Deertoe (Truncilla truncata). Photos: Fisheries and Oceans Canada.

FIGURE S8. Paper Pondshell (Utterbackia imbecillis). Photos: Fisheries and Oceans Canada.